


The Seattle Process

• <u>The Seattle Weekly</u>, "The usual Seattle process of seeking consensus through exhaustion:" (1983)




Fisherman's Terminal



Washington State Fishing

- 50% of US seafood uses Seattle
- 14,000 jobs, \$3.9B income
- WA catches most fish
- More 85+ ft vessels in WA than any state
- Many AK are owned by WA residents
- Exports more fish than all others combined



SoDo Support Center



1951 Under Construction



Opening





Data

- 237,000 workers downtown
- 27,000 residents
- 280,000 vehicles I5
- 110,000 vehicles 99
- 44% transit to work
- 25% drive
- 1% bike
- 3% walk
- 2M truck trips to port
- 70+ trains a day downtown



- 8M visitors to Pike Market
- 10M pax, 7M walk ons WSF
- 3.5M to Waterfront
- 2.5M to stadiums
- 900K cruise pax
- 8 species salmon (1M fish)



7M Pax Arrive by Ferries



A Short History

- 1953 Viaduct opens
- 1985 Univ Washington engineers warning
- 2001 Nisqually Earthquake
- 2006 State evaluates 70+ alternatives
- 2007 Voters reject both final alternatives
- 2008 Stakeholder committee created
- 2009 Stakeholders reject, propose Tunnel + Transit
- 2009 Legislature, Governor, City, Port agree
- 2011 Voters accept Tunnel

Alaskan Way Viaduct Stakeholders

Interest Groups	Labor	Business	siness Neighborhoods		
Transportation Choices	KCLC	DSA	NE & NW Seattle (2)		
FutureWise	ILWU	Chamber	Southeast County (
People for Puget Sound		Pike Pl	Pike Place		
		Waterfr	Waterfront		
Sierra Club		Maritime	Belltown		
People's Waterfront		BINMIC	Uptown		
Working Families Elevated		Stadiums In	International District		
Allied Arts		Manuf Ind Council	Ballard/Fremont (2)		
Cascade Bike Club			West Seattle (2)		
			Southwest County		



Alaskan Way Viaduct Guiding Principles

6 Principles and 27 Measures to Evaluated Alternatives

- 1. Improve Public Safety
- 2. Provide Efficient Movement of People and Goods, Now & Future
- 3. Maintain or Improve Economies: Seattle, region, port, state
- 4. Enhance Waterfront, Downtown, Neighborhoods for People
- 5. Solutions that are Fiscally Responsible
- 6. Improve Health of Environment



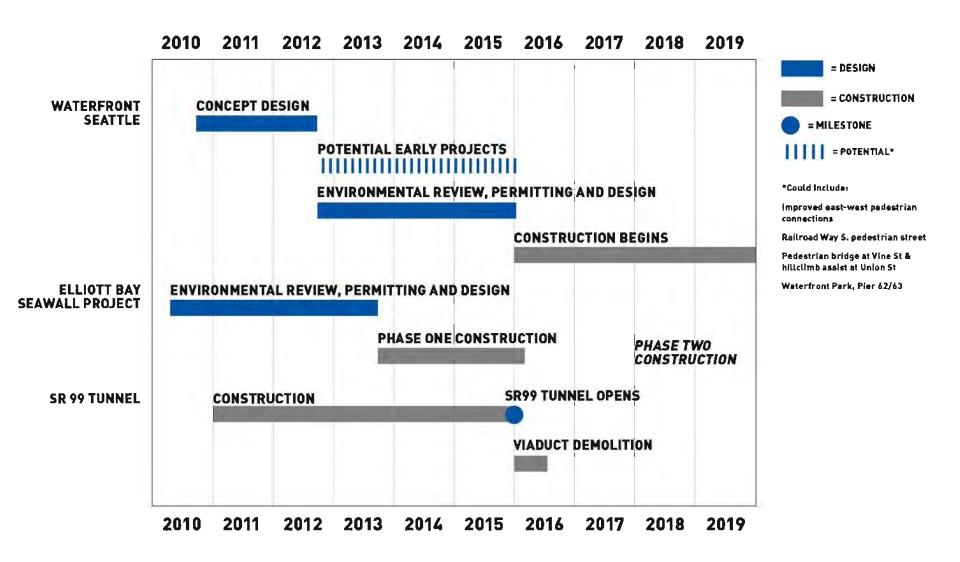
Alaskan Way Viaduct Winnowing Scenarios

Ja	nuary	June	December 11 Hybrids Emerge	January 13
			Trybrids Emerge	
Α	Demand Mgmt/ Low Capital	Demand		
В	Surface Boulevard AK Way	Surface		
С	Alaskan Way Couplet	Couplet	Couplet	
D	4-Lane Elevated	Elevated	Elevated	
Ε	Integrated Elevated	Integrated		
F	Bored Tunnel	Bored Tunnel		Bored Tunnel
G	4-Lane Cut & Cover Tunnel	Cut & Cover		+ Transit
Н	4-Lane Lidded Trench	Trench		
I	Alaskan Way Surface X-Way			
J	Retrofit			
K	Elliott Bay Bridge			



The Tunnel + Transit Solution

	Proposed Project Implementation Responsibility				
	State	King County MVET	City of Seattle	Port of Seattle ***	Costs
Moving Forward and Prior Expenditures	\$600 million			\$300 million	\$900 million*
SR 99 Bored Tunnel	\$1.9 billion**				\$1.9 billion
Alaskan Way Surface Street and Promenade	\$290 million		\$100 million		\$390 million
Central Seawall			\$255 million		\$255 million
Utility Relocation			\$250 million		\$250 million
City Streets and Transit Pathways		\$25 million	\$190 million		\$215 million
Transit Infrastructure and Services		\$115 million	\$135 million		\$250 million
Construction Transit Service	\$30 million	\$50 million			\$80 million
Total	\$2.82 billion	\$190 million	\$930 million	\$300 million	\$4.24 billion
Transit Operations Annual Cost		\$15 million			\$15 million



New Committees & Process!

- South Portal Committee
 20 members
- North Portal Committee
 18 members
- Central Waterfront Committee
 34 members
- --Design Committee
 12 members
- --Park Operations
 8 members
- --Public Outreach
 12 members
- --Finance6 members
- Waterfront Parking Committee
 35 members
- Seawall Stakeholders Com
 45 members
- Waterfront Tolling Commission
 15 members



Program Overview

The Alaskan Way Viaduct Replacement Program includes projects led by the Washington State Department of Transportation, City of Seattle, King County and Port of Seattle.



Largest Bored Tunnel Ever

Tunnel:

- 57' diameter, single bore tunnel.
- Two lanes of traffic each way
- Approximately 9,000 ft long
- Between 30 and 200 feet down
- Dig in 2013; open to drivers 15.

Alaskan Way surface street:

- Four-lane roadway with two lanes in each direction.
- Carries approximately 25,000 vehicles per day.



Biggest Boring Machine

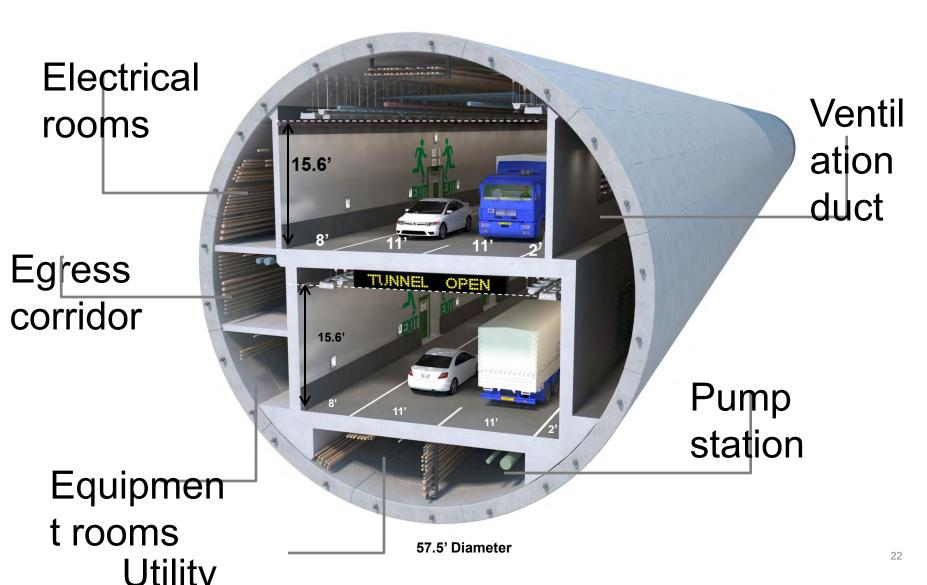
WS Ferry Wenatchee

Boring Head





Tunnel Design



More Transit



Existing and Planned Streetcar

Waterfront Connector


Some Waterfront Park Issues

- 150 ft elevation change
- 9,000 to 25,000 vehicles/day street
- 15 ft tides, rising sea levels
- Overheight, Overlimit, Hazmat truck route
- 1M Salmon Spawning
- Who can pay in recession?
- 7M ferry pax

James Corner Field Ops


After the Fall

CONTINUOUS ELEMENTS ALASKAN WAY, ELLIOTT WAY AND THE TIDELINE PROMENADE



The North Waterfront

PLACES ALONG THE WATERFRONT UNION STREET PIER, AQUARIUM PLAZA, PIER 62/63, OVERLOOK WALK AND THE BELLTOWN BLUFF




Connecting Pike Market & Water



Overlook Walk Detail



New Pier 62-63



New Pier 62-63



New Roller Rink P62-63



Aquarium Classrooms



Aquarium Doubles



Bikes, Peds, Vehicles



Mist Cloud—New Union Pier

MIST CLOUD



Mistless Cloud



Promenade, Gardens, Piers--S

Promenade, Gardens, Piers--N



New Beach at South End

SEAWALL BEACH AND BOARDWALK



From Atop New Concert Pier


LONG-TERM PROJECT CONCERTS AT THE AMPHITHEATER



Open Issues

- Seawall Bond passed with 75% vote
- Funding of Park Phase—city, philanthropy
- LID financing to come
- Seek Endowment to Operate Park
- Redevelopment of Washington Ferry Terminal
- The Concert Pier

Next Steps



Thanks

- Washington Dept of Transportation
- Seattle Dept of Transportation
- Metro—King County
- Vigor Shipyard
- Paul Dorpat
- James Corner Field Operations
- Port of Seattle
- Seattle Marine Business Coalition
- All Voting Members of the Academy
- Washington State Ferries
- Seattle Aquarium
- Pike Place Market
- Seattle Historic Waterfront Assn.